

Maden Tetkik ve Arama Dergisi

http://dergi.mta.gov.tr



Research Article

Gold deposits and mineralization studies: a 2018-2022 Scopus-based bibliometric analysis

Svetlana Kamagurova* 💿

*Institute of Mineral Resources, Tashkent, Uzbekistan.

Keywords: Database, VOSviewer, Publications, Journal, Authors.

ABSTRACT

Gold is an important source of economic development and international relations. The accumulation of this element and the formation of deposits is an urgent research problem. The variety of types of deposits, conditions of their formation, and methods of deposit development are of interest to many researchers. Thus, in order to understand the demand for this area, a bibliometric analysis was carried out using the keywords "gold deposits" and "gold mineralization" for a five-year period. The database was acquired from the Scopus and included 793 articles from 77 countries. Statistical analysis was done using the VOSviewer and Mapchart software. Among top published countries China, Australia, and Canada took the highest ranks. Top 3 authors stand out as having a high H-index, which indicates their high qualifications in this field. The most popular journal publishing these studies is Ore Geology Review with 259 publications. However, the most cited articles are published in Mineralium Deposita, Economic Geology, Geological Journal, Gondwana Research, Earth-Science Reviews, Geoscience Frontiers, and Geochimica et Cosmochimica Acta. All of these journals are related to Earth and planetary sciences. The large gold mining provinces of China, Australia, and Accepted Date: 03.03.2023 Canada are a key factor in the high publication rate among researchers.

1. Introduction

Received Date: 31.08.2022

Gold is one of the elements in the geological history of the Earth that can concentrate large quantities suitable for extraction (Goryachev, 2019). At present, the reasons for the formation of large deposits and belts with a predominance of one or more metals remain unclear. Possible reasons may be the distribution of metal concentrations, favorable redox conditions, and other parameters. Understanding these reasons is the subject of a significant and complex series of studies and is essential for planning the exploration of new fields (Sillitoe, 2008; Vural and Safari, 2022). Gold is found in different types of deposits and conditions. Over the last decade, there has been significant progress in the identification, classification, and characterization of gold deposits, leading to a better understanding of the main types of deposits (Nguimatsia et al., 2017).

Gold is an important and valuable resource for international, political, and economic relations (Vural, 2020). A deeper understanding of the origins of gold will ensure the full and efficient use of this resource, which will improve the well-being of the country (Shawe, 1988). Successful exploration of gold deposits is impossible without scientifically based forecasts, the reliability of which can be significantly increased by developing integrated methods for exploring gold deposits and creating classifications based on them (Savva et al., 2022). The classification of gold deposits provides the basis for resource estimation studies and the development of exploration strategies to evaluate prospects (Robert et al., 1997). Over the past 15 years, a significant amount of new gold mining data has been discovered, confirming the wide diversity of gold deposit types. To consistently classify gold deposits, it is necessary to generalize and synthesize information, as a result, 16 types were identified (Robert et al.,

Citation Info: Kamagurova, S. 2024. Gold deposits and mineralization studies: a 2018-2022 Scopus-based bibliometric analysis. Bulletin of the

Mineral Research and Exploration xxx, x-x. https://doi.org/bulletinofmre.1450727

1997). Also, Kreyter V. M. and his followers worked on the classification of geological and industrial types. Thus, the geological-industrial type of deposits are deposits united by a similar material composition of ores and genesis, as well as belonging to certain formations (Kreyter, 1968; Robert et al., 1997; Groves et al., 1998; Konstantinov et al., 2007; Titley and Zurcher, 2008; Nguimatsia et al., 2017; Shapovalov, 2019).

Gold is fundamentally found in local shape, ordinarily alloyed with Ag, and in a few cases with Cu, Hg or Pd, and the diverse amalgam compositions of gold may be characteristic of distinctive sources of mineralization (Morrison et al., 1991; Knight et al., 1999; Chapman et al., 2009, 2017). Searching for gold is a labor-intensive and time-consuming process. The depletion of the world's shallow deposits leads to a decrease in its supply on the market, respectively, to an increase in its demand and price (Nguimatsia et al., 2017). Thus, mining companies have increased their interest in the prospecting and exploration of gold deposits. To solve this problem and search for new areas, areas, and deposits, mining enterprises conduct research to characterize and classify the deposit, both to facilitate the search for new deposits and to exploit existing ones (Nguimatsia et al., 2017).

Researchers all over the world are conducting gold-related investigations. Many research articles have been written by researchers from China (Liu et al., 2020; Wang et al., 2019, 2022), Australia (Jia et al., 2020; Dunga et al., 2021; Wilkins and Quayle, 2021), Russia (Chernykh, 2019; Milovsky et al., 2019; Nagornaya et al., 2020), the USA (Huff et al., 2020; Mercer, 2021; Taylor et al., 2022), Africa (Fuchs et al., 2021; Mvile et al., 2021; Perret et al., 2021), India (Mishra et al., 2018; Sahoo et al., 2018; Chinnasamy et al., 2021), and Japan (Faye et al., 2018; Hattori and Kano, 2019; Sorulen et al., 2019). For instance, Chinese researchers are studying the age and genesis of Early Cretaceous igneous rocks at the Yongxin deposit (Zhao et al., 2019), Paleoproterozoic Mineralization of the Lijiapuzi Gold Deposit in the Liaodong Peninsula, (Zhao et al., 2022), the structural characteristics and control of mineralization on the Tibetan Plateau (Zhao et al., 2019), and the geology and genesis of the Unkurtash intrusion-related gold deposit in Kyrgyzstan (Zhao et al., 2022). Egyptian researchers are studying geochemistry, geochronology, and gold mineralization in the eastern desert (Zoheir

et al., 2019*a*, 2019*b*, 2019*c*, 2019*d*, 2020). Russian researchers are engaged in the composition of oreforming fluids in Primorye (Stavrova et al., 2020), geophysical research to identify ore-controlling structures (Solovyov et al., 2019), the conditions for the formation of mineralization in Yakutia (Sivkov et al., 2021), and the characteristics of placer gold in Transbaikalia (Savichev et al., 2021). Researchers from Australia are also studying rift structures (Thébaud et al., 2018; Ramos et al., 2021), tectonic settings (Thébaud et al., 2018), the formation of gold mineralization (Petrella et al., 2020) and nanoscale research (Kontonikas-Charos et al., 2018).

Bibliometric analysis has become a modern method for processing large volumes of scientific data. This method is popular due to the availability of software for data processing, as well as simple databases such as Scopus, Web of Science, Elsevier, etc (Donthu et al., 2021). In the geological field, bibliometric analysis is also popular and focuses on different areas. Research includes paleontology (Karmaoui, 2022), volcanology (Lerner et al., 2023), mining and mineral processing (Rojas-Sola and Aguilera-García, 2015), remote sensing (Vural et al., 2017; Zhang et al., 2017, 2019; Duan et al., 2020; Wu et al., 2020; Bai et al., 2022), geophysical research (Mulet-Forteza et al., 2020; Zhang et al., 2023), flotation (Lieberknecht et al., 2017), geotourism (Herrera-Franco et al., 2020), the use of artificial intelligence for geological research (Jiang et al., 2022), landslide phenomena (Khasanov et al., 2021; Lima et al., 2022).

Researchers use bibliometric analysis for a variety of purposes. These studies help researchers understand the relevance of the topic, learn something new, and contribute to the development of their field (Donthu et al., 2021). This article analyzes articles from the Scopus database over the past 5 years using the bibliometric analysis method. As a result, an analysis was carried out by the number of publications, research institutions and their relationships, countries, top journals, as well as authors and their collaboration with each other.

2.Materials and methods

2.1 Data source

The current research was done using from Scopus database. Two main keywords "gold deposit" and "gold mineralization" were chosen for the analysis.

Following searching criteria was applied from the advanced search option: TITLE-ABS-KEY ("gold deposit*" AND "gold mineralization") AND (LIMIT-TO (PUBSTAGE, "final")) AND (LIMIT-TO (LANGUAGE, "English")) AND (LIMIT-TO (SUBJAREA, "EART")) AND (LIMIT-TO (PUBYEAR, 2018) OR LIMIT-TO (PUBYEAR, 2019) OR LIMIT-TO (PUBYEAR, 2020) OR LIMIT-TO (PUBYEAR, 2021) OR LIMIT-TO (PUBYEAR, 2022)). The total number of publications in the database with these keywords is 793.

2.2 Research methods

The Scopus database is convenient to use, as it contains a large number of articles, therefore, the

research will have a good result (Li et al., 2023). The software VOSviewer (version 1.6.19) (Van Eck and Waltman, 2010) and Mapchart helped to analyze the database.

Database visualization makes it possible to conduct analysis quickly and efficiently. Visualization tools allow you to create high-quality and easy-to-read illustrations.

As shown in Figure 1, the database consists of several sections. In the following sections all databases were used for research (Affiliation, Author, Country, Doctype, Finding sponsor, Source, Subject area, Year).

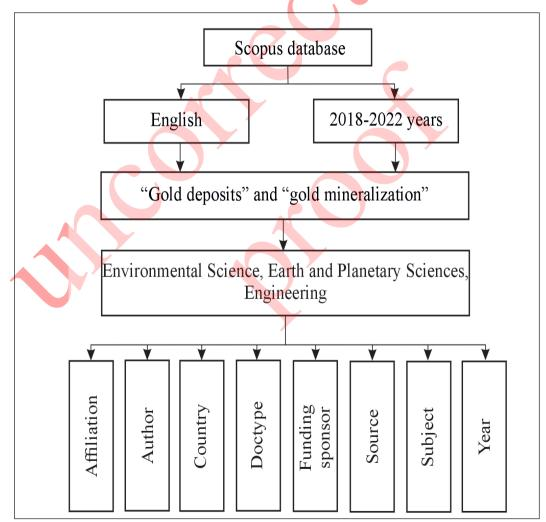


Figure 1- Methodology flowchart for the research.

3. Results

3.1 Number and type of publications

As stated earlier, the database contains 793 articles in world studies. The number of publications over the past five years is demonstrated in Figure 2. The figure shows that the number of publications increases every year, however, in 2020 and 2022 it was at the same level. The ratio by publication type is illustrated in Figure 3. As the figure shows, the largest number of publications is represented by research articles (91.05%). A smaller number of publications belong to conference papers (3.91%) and reviews (3.66%). There are also book chapters, letters, and notes (1.39%).



Figure 2- Number of publications by the year on gold deposits and mineralization.

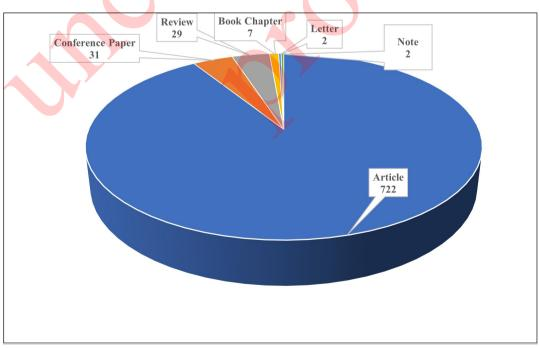


Figure 3- Type of publications on gold deposits and mineralization.

3.2 Top authors publishing information about gold deposits

Researchers, of course, make great contributions to science. The database includes 160 authors who have published their research. The top 16 authors who published the largest number of studies are presented in Figure 4. Statistical analysis illustrates that since 2018 Santosh, M. published 26 research articles in journals included in the Scopus database. Deng. J and Groves, D. I. published 24 and 23 articles, respectively. Other authors, such as Li, S. R., Li J. W., and Fan H. R. wrote the same number of articles, 15, which is a third less than the top 3 authors. Yang L. and Yang, K. F. published 10 research articles.

Using the VOSViewer program, a diagram of the relationship between the authors was constructed. When drawing up the diagram in the settings, the minimum number of documents of an author was selected - 5. Subsequently, there were 143 meet the threshold. For each of the 143 authors, the total strength of the co-authorship links with other authors was calculated. The result was the following relationship (Figure 5).

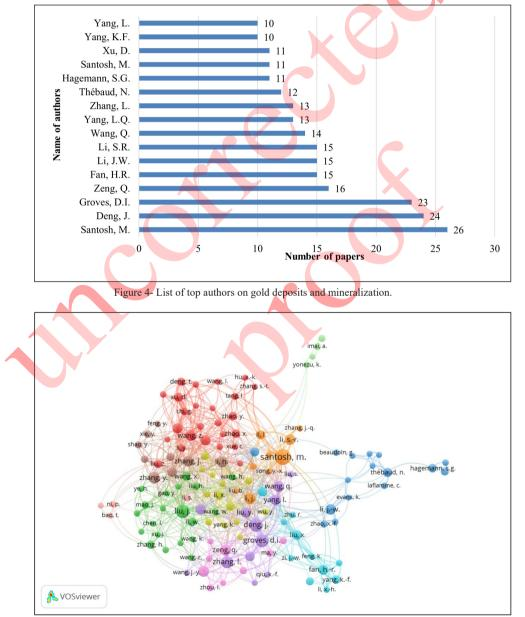


Figure 5- Top highly cited authors on gold deposits and mineralization.

3.3 Top countries on gold deposits and gold mineralization

Statistical analyses were also performed by country. 77 countries used the keywords "gold deposit" and "gold mineralization" in their studies. The total number of publications between countries is 1272, of which 1112 publications (87.42%) are from 21 countries, and the remaining percentage comes from other countries (12.58%). The 21 countries with the highest scores for academic productivity are shown in Figure 6. As can be seen from the figure, the most published country is China. Over the past 20 years, interest in gold exploration has increased in China due to the importance of the country's economic development (Zhou et al., 2002; Zhong et al., 2018; H. Zhou et al., 2019; L. Zhou et al., 2019; X. Zhou et al. 2019; Z. Zhou et al. 2019; Zhou et al., 2021; X. Zhou et al., 2022; Y. Zhou et al. 2022; Z. Zhou et al., 2022). This is confirmed by the figures, since in China over the past 5 researchers published 407 times, 242 times more than Australia, which is in second place. During this time, 100 publications were published in Canada and 76 in Russia. In other countries, the number of publications is small.

The relationship between countries is shown in Figure 7. To construct the figure, the following parameters were chosen: A minimum number of documents of a country – 4, as a result, there were 82 countries, and the threshold was chosen equal to 40. The figure also confirms that Chinese, Australian, Canadian, and Russian researchers are the most active in this area of research. 407 articles by Chinese researchers have 242 connections and 5278 citations, 163 Australian articles have 187 connections and 2932 citations. Canadian and Russian articles received 98 and 11 connections and 816 and 258 citations, respectively.

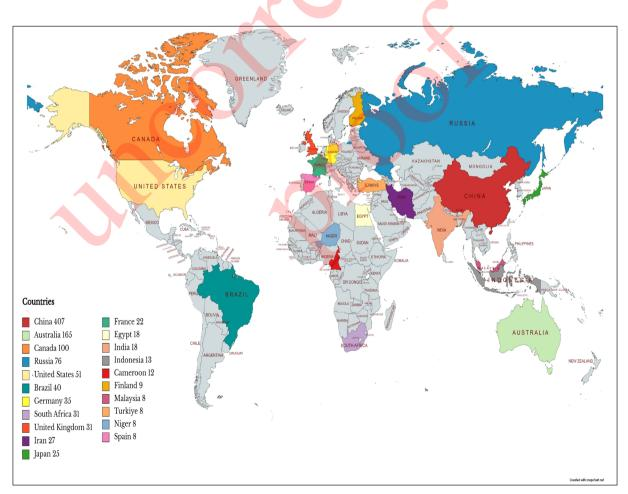


Figure 6- Distribution of the top 21 countries with publications on gold deposits and mineralization.




Figure 7- The cooperation network of the most productive countries on gold deposits and mineralization.

3.4 Top organizations published articles and funding sponsor

In total, 160 scientific institutions have published their research since 2018. As discussed in the previous subsection, the most published country is China. This is confirmed by the following Figure 8. Researchers University of Geosciences wrote China 106 publications. The Chinese Academy of Sciences and State Key Lab for Geological Processes and Mineral Resources published almost the same number of papers, 90 and 89, respectively. School of the Earth Sciences and Resources, The University of Western Australia and China University of Geosciences published at a level of 60-70 articles. Russian Academy of Sciences has 45 publications, and The University of Adelaide has 40. Central South University finishes in the top 15 institutes with 39 publications.

Among sponsoring companies, the National Natural Science Foundation of China is the leader,

as it has sponsored 246 publications. The National Key Research and Development Program of China provided 2 times less sponsorship. The Ministry of Science and Technology of the People's Republic of China sponsored 72 publications, China Geological Survey-58. Fundamental Research Funds for the Central Universities, China University of Geosciences, Wuhan, sponsored 40-60 publications. Higher Education Discipline Innovation Project, Natural Sciences and Engineering Research Council of Canada, National Basic Research Program of China (973 Program), Chinese Academy of Sciences sponsored an average of 25 publications. About 20 publications were sponsored by the China Postdoctoral Science Foundation, China Scholarship Council, State Key Laboratory of Geological Processes and Mineral Resources, Conselho Nacional de Desenvolvimento Científico e Tecnológico, Russian Foundation for Basic Research (Figure 9).

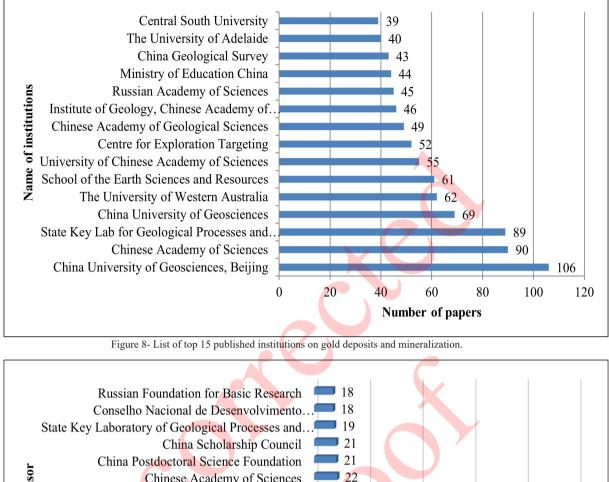




Figure 9- List of top funding sponsor on gold deposits and mineralization.

3.5 Keyword analysis

Using the program VOSviewer a keyword ratio was created. When analyzing the minimum occurrence frequency of keywords was set as 50. After human error correction and screening, 5094 keywords were formed, and 546 complex association network lines were formed between each keyword. The larger the keyword circle is, the higher the frequency of its appearance. For each of the 49 keywords, the total strength of the cooccurrence links with other keywords was calculated. The result was 4 clusters: the first had 18 keywords, the second and third had 12 keywords, and the fourth had 7 keywords. The result was the following relationship (Figure 10).




Figure 10- Keyword co-occurrence network diagram on gold deposits and mineralization.

3.6 Mainstream Journals publishing about gold deposits

Among the top journals for publications on gold deposits and gold mineralization, the journal Ore Geology Reviews is in the first place. The number of publications over the past 5 years in this journal is 259. In the Minerals journal, 196 articles were less. In the journals Economic Geology, Mineralium Deposita, Geological Journal, and Journal of Geochemical Exploration, the number of publications is 28-37 articles. In other journals, the number of publications varies from 12 to 14 (Figure 11).

The purpose of the Ore Geology Reviews journal is to publish articles in the field of the geology of ore and non-metallic minerals; land and ocean research; economic geology, exploration, and mining; mineralogy, petrography, petrology, petrogenesis; regions and belts; laboratory, field, and geological (including stratigraphic, structural, remote sensing) studies; geochemical, geophysical and mathematical research methods.

Minerals journal covers the broad fields of mineralogy, mineral geochemistry and geochronology, economic mineral resources, mineral exploration, innovative mining techniques, and advances in mineral processing. Economic Geology, Mineralium Deposita, Geological Journal, and Journal of Geochemical Exploration accept publications in the fields of Economic Geology, Geochemistry and Petrology, Geology and Geophysics.




Figure 11- Top 10 Journals by number of publications on gold deposits and mineralization.

3.7 Top cited papers by authors

Citation analysis is performed to determine the importance of a publication. This analysis helps authors and researchers understand how popular the research topic is and whether it is of interest to researchers (Li et al., 2023).

Analyzing the citations of articles in Table 1 where the name of the article, year, name of the journal, and the number of citations of this article are shown. Here we can see that the most cited article is an article "A holistic model for the origin of orogenic gold deposits and its implications for exploration" in the journal Mineralium Deposita with 195 citations. Less cited is the article "An integrated mineral system model for the gold deposits of the giant Jiaodong province, eastern China" in the journal Earth-Science Reviews. There are only 2 fewer citations in the article "In situ dating of hydrothermal monazite and implications for the geodynamic controls on ore formation in the Jiaodong gold province, eastern China" in a journal Economic Geology with 159 references. The article "Metal remobilization and ore-fluid perturbation during episodic replacement of auriferous pyrite from an epizonal orogenic gold deposit" in the journal Geochimica et Cosmochimica Acta is in 10th place with 64 links.

The relationship between the titles of the articles was also built. For construction, the minimum number of repetitions was chosen - 10, resulting in 2895 matches and a threshold equal to 24 titles. The most common words in publication titles are "Mineralization" and "Orogenic gold deposit" (Figure 12).

4. Discussion and conclusion

By analyzing the number of citations of articles, you can determine the quality and novelty of scientific research (Jumaniyazov et al., 2023). This section provides a citation analysis for the 10 most cited articles for the period 2018-2022. The analysis was carried out in 5 sections: the title of the article, the area of research, the number of publications, the country, and the number of citations of the article (Table 2).

The Table 2 illustrates that Chinese researchers are the most active, but Canadian and Australian researchers are not far behind them. According to statistics, Chinese researchers cited the work data 1092 times (73.04%), Australian researchers 17.06 (32.49%), and Canadian researchers 72 (4.82%). The rest of the countries compared to China, Australia, and Canada 76 times (5.08%).

Table 1 - Top 10 cited publications.

Title of the publication	Year	Journal name	Number of citations	
A holistic model for the origin of orogen- ic gold deposits and its implications for exploration(Groves et al., 2020)	2020	Mineralium Deposita	195	
An integrated mineral system model for the gold deposits of the giant Jiaodong province, eastern China(Deng et al., 2020c)	2020	Earth-Science Re- views	161	
In situ dating of hydrothermal monazite and implications for the geodynamic controls on ore formation in the Jiaodong gold province, eastern China(Deng et al., 2020a)	2020	Economic Geology	159	
Remobilization of metasomatized man- tle lithosphere: a new model for the Jiaodong gold province, eastern Chi- na(Deng et al., 2020b)	2020	Mineralium Deposita	119	
Mesozoic Orogenic Gold Mineralization in the Jiaodong Peninsula, China: A Fo- cused Event at 120 ± 2 Ma during Cool- ing of Pregold Granite Intrusions(Zhang et al., 2020)	2020	Economic Geology	106	
Ancient deep roots for Mesozoic world- class gold deposits in the north China craton: An integrated genetic perspec- tive(Yang and Santosh, 2020)	2020	Geoscience Frontiers	89	
Regional structural control on the distri- bution of world-class gold deposits: An overview from the Giant Jiaodong Gold Province, China(Deng et al., 2019)	2019	Geological Journal	86	
Ore-forming processes of the daqiao epizonal orogenic gold deposit, west qinling orogen, China: Constraints from textures, trace elements, and sulfur iso- topes of pyrite and marcasite, and raman spectroscopy of carbonaceous materi- al(Wu et al., 2018)	2018	Economic Geology	83	
Decratonic gold mineralization: Evi- dence from the Shangzhuang gold de- posit, eastern North China Craton(Cai et al., 2018)	2018	Gondwana Research	77	

N⁰	Name of article	Subject area	Number of publications	Country	Number of citations
		Earth and planetary sciences	200	China	129
1	A holistic model for the origin of oro- genic gold deposits and its implications for exploration	р.:	12 -	Australia	41
		Environmental science		Canada	27
		.	9	Germany	10
		Engineering		United Kingdom	10
2	An integrated mineral system model for the gold deposits of the giant Jia- odong province, eastern China	Earth and planetary sciences	174	China	176
		Computer Science	7	Australia	25
2		Material Science	7	Canada	11
		Material Science		United Kingdom	8
3	In situ dating of hydrothermal monazite and implications for the geodynamic controls on ore formation in the Jiaodong gold province, eastern China	Earth and planetary sciences	168	China	166
		Material Science	4	Australia	26
		Commuton Science	2	United States	7
		Computer Science		Canada	8
4	Remobilization of metasomatized man- tle lithosphere: a new model for the Jiaodong gold province, eastern China	Earth and planetary sciences	126	China	124
		Environmental science	3	Australia	24
		Material Science	2	Hong Kong	5
5	Mesozoic Orogenic Gold Mineraliza- tion in the Jiaodong Peninsula, China: A Focused Event at 120 ± 2 Ma during Cooling of Pregold Granite Intrusions	Earth and planetary sciences	114	China	115
		Environmental science	4	Australia	15
		Computer Science	2	Canada	4
6	Ancient deep roots for Mesozoic world-class gold deposits in the north China craton: An integrated genetic perspective	Earth and planetary sciences	90	China	87
				Australia	56
		Economics, Econometrics and Finance	1	Japan	9
		Environmental science	1	South Korea	7
				South Africa	5
	Regional structural control on the dis- tribution of world-class gold deposits: An overview from the Giant Jiaodong Gold Province, China	Earth and planetary sciences	87	China	85
7		Environmental science	5	Australia	16
		Material Science	5	Canada	5
8	Ore-forming processes of the daqiaoepizonal orogenic gold deposit, west qinling orogen, China: Con- straints from textures, trace elements, and sulfur isotopes of pyrite and marcasite, and raman spectroscopy of carbonaceous material	Earth and planetary sciences	84	China	77
		Engineering	3	Australia	20
		Computer Science	2	Canada	10
	Decratonic gold mineralization: Ev- idence from the Shangzhuang gold deposit, eastern North China Craton	Earth and planetary sciences	80	China	77
)		Environmental science	2	Australia	17
9			2	France	5
		Material Science		South Korea	5
10	Metal remobilization and ore-fluid per- turbation during episodic replacement of auriferous pyrite from an epizonal orogenic gold deposit	Earth and planetary sciences	63	China	56
			2	Australia	15
		Environmental science		Hong Kong	5
		Chemical Engineering	1	Canada	7
			1	France	5

Table 2- List of top 10 cited publications by authors and subjects in the world.

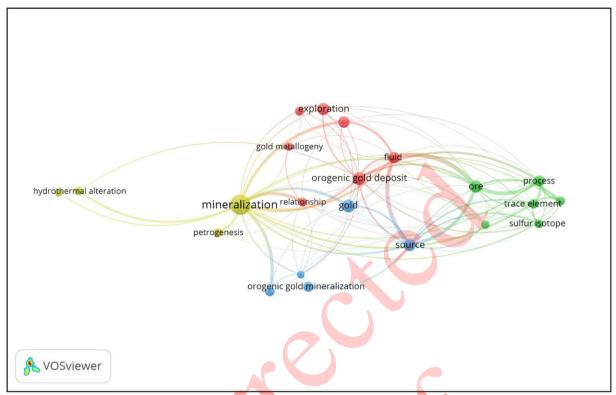


Figure 12- The relationship between the titles of the articles on gold deposits and mineralization.

The journal Mineralium Deposita in which articles 1 and 4 were published is published by Springer Nature. This journal is German and has been in the Scopus database since 1966. The magazine's Cite Score is 11.1 for 2022 and is in Q1. Earth-Science Reviews, published by Elsevier, is a Dutch journal and has been listed in the Scopus database since 1966. It published 2 articles "An integrated mineral system model for the gold deposits of the giant Jiaodong province, eastern China". Has a Cite score of 20 and is included in Q1. The American Journal Economic Geology published by the Society of Economic Geologists, Inc. is included in Q1 and has a Cite Score of 8.8. This journal published 3, 5 and 8 articles. In the Scopus database since 1905. Geoscience Frontiers is a relatively new journal (included in the Scopus database since 2010), with a Q1 and Cite Score of 15.3. The publisher of the journal is China University of Geosciences (Beijing) and Peking University.The English Geological Journal has a slightly lower rating (Q2). It is published by Wiley-Blackwell and has a Cite Score of 4.2. The database lists excerpts from 1951 to 1954, 1956 to 1957, and 1961 to the present. The Journal of Gondwana Research is an American journal published by Elsevier. It has been listed in the Scopus database since 1997, and has a Q1 and a Cite Score of 10.4. The latest journal Geochimica et Cosmochimica Acta has a Q1 and a Cite Score of 9.4. It is an English publishing house of Elseiver and has been listed in the database since 1950.

As can be seen in Figure 4, 3 authors are very active in scientific research. For example, Groves, David Ian has 327 publications (434 co-authors), including international collaborations (91.3%). H-index is – 76. Santosh, M.Warrier has 1323 publications (2028 co-authors) with H-index – 122. Also works closely in international collaboration (86.8%) and academic collaboration (1.4%). Deng, Jun has 274 publications (540 co-authors) with an H-index of 61. He is no less active in international (52.5%) and academic (1.9%) collaboration.

The authors of the first article entitled "A holistic model for the origin of orogenic gold deposits and its implications for exploration" (Groves et al., 2020) are Australian and Chinese researchers David I. Groves, M. Santosh, Jun Deng and others. The article talks about orogenic deposits and methods for their formation. For many years, there has been debate among researchers about the origin of these deposits. Two variants of formation are given: 1 – weathering of deep supracrustal strata and 2 – model with the participation of a subcrustal source (Wyman et al., 2016). Jiaodong Province potentially belongs to the second model of orogenic deposit formation.

The authors of the second article, "An integrated mineral system model for the gold deposits of the giant Jiaodong province, eastern China" (Deng et al., 2020c) are also representatives of China and Australia. The article talks about the huge Jiaodong gold province and also about the disputes about the source of this gold. The deposits of Jiaodong Province are located in granite intrusions and are Precambrian formations. The authors use a mineral systems approach model (Wyman et al., 2016). In addition, the article provides previous models of formation, the tectonic history of the area, and the geodynamic setting, as well as types of mineralization in the province.

The article "In situ dating of hydrothermal monazite and implications for the geodynamic controls on ore formation in the Jiaodong gold province, eastern China" is authored by Chinese, Australian, and American researchers. The study used U-Th-Pb high-precision and sensitive high-resolution ion microprobes (SHRIMP) and U-Pb laser ablation-inductively coupled plasma mass spectrometry (LA-ICP-MS) to determine the age of monazite in the Jiaodong gold deposit (Deng et al., 2020*a*). Early studies are presented, which stated that the ore was formed over several tens of millions of years. New research shows that gold formed over a short period of about 120 million years.

In the article "Remobilization of metasomatized mantle lithosphere: a new model for the Jiaodong gold province, eastern China," the authors present a new model for the formation of the Jiaodong Gold Province. The authors conclude that disputes about the origin of orogenic deposits in this province arose due to the processes associated with their genesis, which are multi-stage and complex compared to other provinces of the world (Deng et al., 2020*b*).

The article "Mesozoic Orogenic Gold Mineralization in the Jiaodong Peninsula, China: A Focused Event at 120 ± 2 Ma during Cooling of Pregold Granite Intrusions" talks about the Jiaodong gold deposits located along fault contacts of Upper Jurassic granite and metamorphic rocks of Lower Cretaceous granite. The article provides evidence that the deposits are orogenic, not intrusive, but intrusions are good traps for fluids (Zhang et al., 2020).

"Ancient deep roots for Mesozoic worldclass gold deposits in the north China craton: An integrated genetic perspective" is an article by Chinese researchers containing information about the North China Craton and factors contributing to the formation of large gold deposits. The authors propose a new genetic model based on an assessment of the isotopic signatures of host Mesozoic igneous intrusions. The model assumes the processing of ancient gold archives in the lower crust generated as a result of subduction, underplating and cumulation (Yang and Santosh, 2020).

"Regional structural control on the distribution of world-class gold deposits: An overview from the Giant Jiaodong Gold Province, China" article by authors (Deng et al., 2019) discusses the importance of exploration of old and new deposits in Jiaodong Province, since the structural evolution of the province is still poor studied.

In the article "Ore-forming processes of the dagiao epizonal orogenic gold deposit, west ginling orogen, China: Constraints from textures, trace elements, and sulfur isotopes of pyrite and marcasite, and raman spectroscopy of carbonaceous material," the authors (Wu et al., 2018) characterized the Daqiao deposit, which has a complex paragenesis, consisting of 4 sulfide stages. Trace element analysis using laser ablation-inductively coupled plasmamass spectrometry (LA-ICP-MS) showed low levels of gold and other elements, indicating an anoxic sedimentary environment. Raman spectroscopy analysis showed that the carbonaceous material was poorly crystallized. The result of the study is the conclusion that the deposit has a shallow-crustal epizonal orogenic type associated with orogenic deformation and regional metamorphism.

In the article "Decratonic gold mineralization: Evidence from the Shangzhuang gold deposit, eastern North China Craton," the authors discuss the Shangzhuang disseminated and stockworktype deposits. Mineralization is represented by hydrothermally altered halos in the host rocks with the intrusion of mineralized veins. There are 4 types of fluid inclusions in the field. Isotopic studies show that the fluids subsequently mixed with meteoric waters. The authors concluded in favor of the decratonic model of the Shanzhuang deposit (Cai et al., 2018). The latest article "Metal remobilization and ore-fluid perturbation during episodic replacement of auriferous pyrite from an epizonal orogenic gold deposit" belongs to Chinese-Australian researchers. This article provides information on the Daqiao deposit, which used a new combination of methods to remobilize and reconcentrate gold: laser ablationinductively coupled plasma-mass spectrometry (LA-ICP-MS), nanoscale secondary ion mass spectrometry (NanoSIMS) and mass spectrometry, secondary ion spectrometry (SIMS) (Wu et al., 2019).

The most popular research area is Earth and Planetary Sciences, accounting for 1186 articles (94.73%). In Natural Sciences, the number of articles is 29 (2.32%), in Engineering 4 (0.32%), in Computer Science 13 (1.04%), in Material Sciences - 20 (1.60%). There are also other fields of research here (Economics, Econometrics and Finance, Chemical Engineering), but the number of articles in this field of research is very small.

Considering that gold is one of the most important elements of the earth's crust, its accumulation in the deep-seated structures, the reasons and conditions for the formation of deposits, as well as exploration and production planning, will be relevant for a long time. Search and exploration of gold deposits is a popular direction in the development of the economies of countries.

In this bibliometric analysis, publications from the Scopus database for the period 2018-2022 with the keywords "gold deposit" and "gold mineralization" were analyzed. As the analysis showed, this topic is very popular in the world, since a significant number of articles have been published over the past 5 years. Thus, the following conclusions may be done: in terms of the number of publications, authors, collaborations, and sponsors, Chinese researchers are leaders in this area of research. Nevertheless, in other countries, this topic is also relevant, as evidenced by the number of publications.

By using bibliometric analysis, it became clear that a large number of publications among Chinese, Australian, and Canadian researchers are related to the fact that China has a huge Jiadong gold province, which is of interest to researchers. Quite a few publications are related to gold deposits in eastern Australia. Canadian researchers are exploring the subprovinces of Wawa, Abitibi, and Wabigoon in the Superior province. Thus, it is worth paying attention to other world provinces, especially in Central Asia, where there are low statistics on the publication of gold deposits.

Acknowledgement

This study has been performed within the framework of the "English for Science" program launched by the Ministry of Innovative Development of Uzbekistan. I thank PhD Mukhiddin Juliev for detailed explanations in class and assistance in preparing the article and its publication.

References

- Bai, Y., Sun, X., Ji, Y., Huang, J., Fu, W., Shi, H. 2022.
 Bibliometric and visualized analysis of deep learning in remote sensing. Int. J. Remote Sens. 43, 5534–5571.
- Cai, Y. C., Fan, H. R., Santosh, M., Hu, F. F., Yang, K. F., Li, X. H. 2018. Decratonic gold mineralization: Evidence from the Shangzhuang gold deposit, eastern North China Craton. Gondwana Research.
- Chapman, R., Mileham, T., Allan, M., Mortensen, J. 2017. A distinctive Pd-Hg signature in detrital gold derived from alkalic Cu-Au porphyry systems. Ore Geology Reviews 83, 84–102.
- Chapman, R. J., Leake, R. C., Bond, D. P. G., Stedra, V., Fairgrieve, B. 2009. Chemical and Mineralogical Signatures of Gold Formed in Oxidizing Chloride Hydrothermal Systems and their Significance within Populations of Placer Gold Grains Collected during Reconnaissance. Economic Geology 104, 563–585.
- Chernykh, A. 2019. The specific features of gold metallogeny and associated mineralization in the western part of altai-sayan folded area (Russia). International Multidisciplinary Scientific GeoConference Surveying Geology and Mining Ecology Management, SGEM.
- Chinnasamy, S. S., Hazarika, P., Pal, D., Sen, R., Govindaraj, G. 2021. Pyrite textures and trace element compositions from the granodioritehosted gold deposit at jonnagiri, eastern dharwar craton, india: Implications for gold mineralization processes. Economic Geology.

- Deng, J., Yang, L. Q., Li, R. H., Groves, D. I., Santosh, M., Wang, Z. L., Sai, S. X., Wang, S. R. 2019. Regional structural control on the distribution of world-class gold deposits: An overview from the Giant Jiaodong Gold Province, China. Geological Journal.
- Deng, J., Qiu, K. F., Wang, Q. F., Goldfarb, R., Yang, L. Q., Zi, J. W., Geng, J. Z., Ma, Y., 2020a. In situ dating of hydrothermal monazite and implications for the geodynamic controls on ore formation in the Jiaodong gold province, eastern China. Economic Geology.
- Deng, J., Wang, Q., Santosh, M., Liu, X., Liang, Y., Yang, Liqiang, Zhao, R., Yang, L. 2020b. Remobilization of metasomatized mantle lithosphere: a new model for the Jiaodong gold province, eastern China. Mineralium Deposita.
- Deng, J., Yang, L. Q., Groves, D. I., Zhang, L., Qiu, K. F., Wang, Q. F. 2020c. An integrated mineral system model for the gold deposits of the giant Jiaodong province, eastern China. Earth-Science Reviews.
- Donthu, N., Kumar, S., Mukherjee, D., Pandey, N., Lim, W.
 M. 2021. How to conduct a bibliometric analysis: An overview and guidelines. Journal of Business Research 133, 285–296.
- Duan, P., Wang, Y., Yin, P. 2020. Remote Sensing Applications in Monitoring of Protected Areas: A Bibliometric Analysis. Remote Sens. 12, 772.
- Dunga, J., Sully, D., Hagemann, S. G., Duuring, P., Danyushevsky, L. 2021. Structural setting, wall rock alteration and gold mineralisation of the Mt. Percy gold deposit, Kalgoorlie, Western Australia. Mineralium Deposita.
- Faye, G. D., Yamaji, A., Yonezu, K., Tindell, T., Watanabe, K. 2018. Paleostress and fluid-pressure regimes inferred from the orientations of Hishikari low sulfidation epithermal gold veins in southern Japan. Journal of Structural Geology.
- Fuchs, S., Schumann, D., Martin, R.F., Couillard, M. 2021. The extensive hydrocarbon-mediated fixation of hydrothermal gold in the Witwatersrand Basin, South Africa. Ore Geology Reviews.

- Goryachev, N. A. 2019. Gold Deposits in the Earth's History. Geology of Ore Deposits.
- Groves, D. I., Goldfarb, R. J., Gebre-Mariam, M., Hagemann, S. G., Robert, F. 1998. Orogenic gold deposits: A proposed classification in the context of their crustal distribution and relationship to other gold deposit types. Ore Geology Reviews 13, 7–27.
- Groves, D. I., Santosh, M., Deng, J., Wang, Q., Yang, L., Zhang, L. 2020. A holistic model for the origin of orogenic gold deposits and its implications for exploration. Mineralium Deposita.
- Hattori, K., Kano, K., 2019. Gold Mineralization in Izu Peninsula, Central Japan, during Crustal Extension in Response to Double Subduction. Resource Geology.
- Herrera-Franco, G., Montalván-Burbano, N., Carrión-Mero, P., Apolo-Masache, B., Jaya-Montalvo, M. 2020.
 Research Trends in Geotourism: A Bibliometric Analysis Using the Scopus Database. Geosciences 10, 379.
- Huff, D. E., Holley, E., Guenthner, W. R., Kaempfer, J. M. 2020. Fe-oxides in jasperoids from two gold districts in Nevada: Characterization, geochemistry, and (U-Th)/He dating. Geochimica et Cosmochimica Acta.
- Jia, C., Groves, D. I., Kammermann, M. S., Ryan, D. M., Davies, R. S. 2020. Use of immobile trace elements in gold exploration in the Neoarchean Sandstone Greenstone Belt, Yilgarn Block, Western Australia. Mineralium Deposita.
- Jiang, S., Ma, J., Liu, Z., Guo, H. 2022. Scientometric Analysis of Artificial Intelligence (AI) for Geohazard Research. Sensors 22, 7814.
- Jumaniyazov, I., Juliev, M., Orazbaev, A., Reimov, T. 2023. Marginal lands: a review of papers from the Scopus database published in English for the period of 1979–2022. Soil Sci. Ann. 74, 1–13.
- Karmaoui, A. 2022. Ordovician-Cambrian Palaeontological Heritage of Zagora Province: A Bibliometric Analysis from 1984 to 2020 (Anti-Atlas, Morocco). Geoheritage 14, 55.

- Khasanov, S., Juliev, M., Uzbekov, U., Aslanov, I., Agzamova, I., Normatova, N., Islamov, S., Goziev, G., Khodjaeva, S., Holov, N. 2021. Landslides in Central Asia: a review of papers published in 2000–2020 with a particular focus on the importance of GIS and remote sensing techniques. GeoScape 15, 134–145.
- Knight, J. B., Mortensen, J. K., Morison, S. R. 1999. Lode and placer gold composition in the Klondike District, Yukon Territory, Canada; implications for the nature and genesis of Klondike placer and lode gold deposits. Economic Geology 94, 649–664.
- Konstantinov, M. M., Struzhkov, S. F., Aristov, V. V. 2007. Geological and industrial grouping of gold deposits. Mineral Resources of Russia, Econ. Manag. 15–18.
- Kontonikas-Charos, A., Ciobanu, C. L., Cook, N. J., Ehrig, K., Ismail, R., Krneta, S., Basak, A. 2018. Feldspar mineralogy and rare-earth element (re) mobilization in iron-oxide copper gold systems from South Australia: A nanoscale study. Mineralogical Magazine.
- Kreyter, V. M. 1968. Industrial types of deposits. In Theoretical Foundations of Prospecting and Exploration of Solid Minerals. Nedra, Moscow.
- Lerner, G. A., Williams, G. T., Meredith, E. S., Jenkins, S. F., Barclay, J. 2023. How inclusive is volcanology? Insights from global bibliometric analyses. Volcanica 6, 77–94.
- Li, K., Su, Q., Ma, X., Zhang, H. 2023. Research on Lithium Technology Safety Issues: A Bibliometric Analysis. Sustainability 15, 4128.
- Lieberknecht, G., Matai, P. H. L. D. S., Leal Filho, L. D. S. 2017. Bibliometric analysis on kaolinite flotation. REM, Int. Eng. J. 70, 477–482.
- Lima, P., Steger, S., Glade, T., Murillo-García, F. G. 2022. Literature review and bibliometric analysis on data-driven assessment of landslide susceptibility. J. Mt. Sci. 19, 1670–1698.
- Liu, Z., Mao, X., Ackerman, L., Li, B., Dick, J. M., Yu, M., Peng, J., Shahzad, S. M. 2020. Two-stage gold mineralization of the Axi epithermal Au deposit, Western Tianshan, NW China: Evidence from Re–Os dating, S isotope, and trace elements of pyrite. Mineralium Deposita.

- Mercer, C.N. 2021. Eocene magma plumbing system beneath cortez hills carlin-type gold deposit, Nevada: Is there a deep-seated pluton? Economic Geology.
- Milovsky, G. A., Makarov, V. P., Troitsky, V. V., Lyamin, S. M., Orlyankin, V. N., Shemyakina, E. M., Gil, I. G. 2019. Use of Remote Sensing to Find a Localization Pattern of Gold Mineralization in the Central Part of the Ayan-Yuryakh Anticlinorium, Magadan Oblast. Izvestiya - Atmospheric and Ocean Physics.
- Mishra, B., Pruseth, K.L., Hazarika, P., Chinnasamy, S.S. 2018. Nature and source of the ore-forming fluids associated with orogenic gold deposits in the Dharwar Craton. Geoscience Frontiers.
- Morrison, G. W., Rose, W. J., Jaireth, S. 1991. Geological and geochemical controls on the silver content (fineness) of gold in gold-silver deposits. Ore Geology Reviews 6, 333–364.
- Mulet-Forteza, C., Socias Salvá, A., Monserrat, S., Amores, A. 2020. 80th Anniversary of Pure and Applied Geophysics: A Bibliometric Overview. Pure Appl. Geophys. 177, 531–570.
- Mvile, B. N., Abu, M., Kalimenze, J. 2021. Trace Elements Geochemistry of In Situ Regolith Materials and Their Implication on Gold Mineralization and Exploration Targeting, Dodoma Region, East Africa. Mining, Metallurgy and Exploration.
- Nagornaya, E. V., Baksheev, I. A., Selby, D., Tikhomirov, P. L. 2020. The latest Aptian/earliest Albian age of the Kekura gold deposit, Western Chukotka, Russia: implications for mineralization associated with post-collisional magmatism. Mineralium Deposita.
- Nguimatsia, F. W. D., Bolarinwa, A. T., Yongue, R. F., Ndikumana, J. D. D., Olajide-Kayode, J. O., Olisa, O. G., Abdu-Salam, M. O., Kamga, M. A., Djou, E. S. 2017. Diversity of Gold Deposits, Geodynamics and Conditions of Formation: A Perspective View. OJG 07, 1690–1709.
- Perret, J., Feneyrol, J., Eglinger, A., André-Mayer, A. S., Berthier, C., Ennaciri, A., Bosc, R. 2021. Tectonic record and gold mineralization in the central part of the Neoproterozoic Keraf suture, Gabgaba district, NE Sudan. Journal of African Earth Sciences.

- Petrella, L., Thébaud, N., LaFlamme, C., Miller, J., McFarlane, C., Occhipinti, S., Turner, S., Perazzo, S. 2020. Contemporaneous formation of veinhosted and stratabound gold mineralization at the world-class Dead Bullock Soak mining camp, Australia. Mineralium Deposita.
- Ramos, L. N., Aitken, A. R. A., Occhipinti, S. M., Lindsay, M. D. 2021. Rift structures and magmatism focus VMS and gold mineralisation in the Paleoproterozoic Bryah Rift Basin, Australia. Ore Geology Reviews.
- Robert, F., Poulsen, K.H., Dubé, B. 1997. Gold Deposits and Their Geological Classification. Presented at the In Geophysics and Geochemistry at the Millennium: Proceedings of Exploration 97: Fourth Decennial International Conference on Mineral Exploration, Prospectors and Developers Association of Canada, Toronto, ON, Canada, pp. 209–220.
- Rojas-Sola, J. I., Aguilera-García, Á. I. 2015. Global Bibliometric Analysis of the 'Mining & Mineral Processing' Subject Category From the Web of Science (1997–2012). Mineral Processing and Extractive Metallurgy Review 36, 349–369.
- Sahoo, A. K., Krishnamurthi, R., Sangurmath, P. 2018. Nature of ore forming fluids, wallrock alteration and P-T conditions of gold mineralization at Hira-Buddini, Hutti-Maski Greenstone Belt, Dharwar Craton, India. Ore Geology Reviews.
- Savichev, A. A., Nevolko, P. A., Kolpakov, V. V., Redin, Y. O., Mokrushnikov, V.P., Svetlitskaya, T.V., Sukhorukov, V.P. 2021. Typomorphic features of placer gold from the Bystrinsky ore field with Fe-Cu-Au skarn and Mo-Cu-Au porphyry mineralization (Eastern Transbaikalia, Russia). Ore Geology Reviews.
- Savva, N. E., Kravtsova, R. G., Anisimova, G. S., Palyanova, G. A. 2022. Typomorphism of Native Gold (Geological-Industrial Types of Gold Deposits in the North-East of Russia). Minerals 12, 561.
- Shapovalov, V. S. 2019. About industrial types of own gold deposits of the Russian Federation. Presented at the In Collection of Abstracts of the IX International Scientific and Practical Conference, Proceedings of the Scientific and Methodological Foundations of Forecasting, Prospecting, Evaluation of Deposits of Diamonds, Precious and Non-Ferrous Metals, TsNIGRI, Moscow, Russia, pp. 156–157.

- Shawe, D. R. 1988. The case for gold an introduction to geology and resources of gold in the United States, U.S. Geological survey bulletin 1857. U.S. Geological survey, USA.
- Sillitoe, R. H. 2008. Special Paper: Major Gold Deposits and Belts of the North and South American Cordillera: Distribution, Tectonomagmatic Settings, and Metallogenic Considerations. Economic Geology 103, 663–687.
- Sivkov, D. V., Prokof'ev, V. Y., Chikatueva, V. Y. 2021. New Data on the Conditions of the Formation of Gold Mineralization in the Drazhnoe Deposit, the Republic of Sakha (Yakutia): Evidence from the Study of Fluid Inclusions. Moscow University Geology Bulletin.
- Solovyov, E., Fridovsky, V., Savvin, D. 2019. Geophysical Methods of Identification of Ore Control Structures of Orogenic Gold Deposits in Low-Contrast Terrigenous Rocks by Petrophysical Characteristics. IOP Conference Series: Earth and Environmental Science.
- Sorulen, T. T., Takahashi, R., Tanaka, S., Suzuki, K., Imai, A., Watanabe, Y., Kikuchi, S. 2019. Mineralogical and Geochemical Characteristics of the Utanobori Gold Deposit in Northern Hokkaido, Japan. Resource Geology.
- Stavrova, O. O., Prokofiev, V.Yu., Mokhov, A. V., Bortnikov, N.S. 2020. Askold Gold Deposit (Askold Island, Primorye, Russia): Physicochemical Parameters and Composition of Ore-Forming Fluids. Geology of Ore Deposits.
- Taylor, R. D., Morgan, L. E., Jourdan, F., Monecke, T., Marsh, E. E., Goldfarb, R. J. 2022. Late Jurassic-Early Cretaceous orogenic gold mineralization in the Klamath Mountains, California: Constraints from 40Ar/39Ar dating of hydrothermal muscovite. Ore Geology Reviews.
- Thébaud, N., Sugiono, D., LaFlamme, C., Miller, J., Fisher, L., Voute, F., Tessalina, S., Sonntag, I., Fiorentini, M. 2018. Protracted and polyphased gold mineralisation in the Agnew District (Yilgarn Craton, Western Australia). Precambrian Research.
- Titley, S. T., Zurcher, L. 2008. Regional geology and ore-deposit styles of the trans-border region, southwestern North America. Regional geology and ore-deposit styles of the trans-border region, southwestern North America 75–294.

- Van Eck, N. J., Waltman, L. 2010. Software survey: VOSviewer, a computer program for bibliometric mapping. Scientometrics 84, 523–538.
- Vural, A., Corumluoglu, Ö., Asri, I. 2017. Remote sensing technique for capturing and exploration of mineral deposit sites in Gumushane metallogenic province, NE Turkey. J Geol Soc India 90, 628– 633.
- Vural, A. 2020. Değerli Metallerin Sosyal/Siyasal/ Ekonomik Olaylarla İlişkisinin N-gram Yöntemi İle Değerlendirilmesi. smryj 6, 247–257. https:// doi.org/10.31576/smryj.456
- Vural, A., Safari, S. 2022. Phytoremediation ability of Helichrysum arenarium plant for Au and Ag: case study at Demirören village (Gümüşhane, Turkey). Gold Bull 55, 129–136.
- Wang, J., Liu, Z., Wang, K., Zeng, X., Liu, J., Zhang, F. 2019. Typomorphic characteristics of pyrites from the shuangwang gold deposit, Shaanxi, China: Index to deep ore exploration. Minerals.
- Wang, Y., Xiong, L., Zhong, Z., Ren, S., Zhang, G., Wang, J., Zhang, Y., Song, C. 2022. Typomorphic Characteristics of Gold-Bearing Pyrite and Its Genetic Implications for the Fang'an Gold Deposit, the Bengbu Uplift, Eastern China. Minerals.
- Wilkins, C., Quayle, M. 2021. Structural control of high-grade gold shoots at the reward mine, hill end, New South Wales, Australia. Economic Geology.
- Wu, R., Chen, Jianli, Zhao, J., Chen, Jinduo, Chen, S. 2020. Identifying geochemical anomalies associated with gold mineralization using factor analysis and spectrum–area multifractal model in Laowan District, qinling-dabie metallogenic belt, central China. Minerals.
- Wu, Y. F., Li, J. W., Evans, K., Koenig, A. E., Li, Z. K., O'Brien, H., Lahaye, Y., Rempel, K., Hu, S. Y., Zhang, Z. P., Yu, J. P. 2018. Ore-forming processes of the daqiao epizonal orogenic gold deposit, west qinling orogen, China: Constraints from textures, trace elements, and sulfur isotopes of pyrite and marcasite, and raman spectroscopy of carbonaceous material. Economic Geology.

- Wu, Y. F., Evans, K., Li, J. W., Fougerouse, D., Large, R. R., Guagliardo, P. 2019. Metal remobilization and ore-fluid perturbation during episodic replacement of auriferous pyrite from an epizonal orogenic gold deposit. Geochimica et Cosmochimica Acta.
- Wyman, D.A., Cassidy, K.F., Hollings, P. 2016. Orogenic gold and the mineral systems approach: Resolving fact, fiction and fantasy. Ore Geology Reviews 78, 322–335.
- Yang, C. X., Santosh, M. 2020. Ancient deep roots for Mesozoic world-class gold deposits in the north China craton: An integrated genetic perspective. Geoscience Frontiers.
- Zhang, H., Huang, M., Qing, X., Li, G., Tian, C. 2017. Bibliometric Analysis of Global Remote Sensing Research during 2010–2015. IJGI 6, 332.
- Zhang, L., Weinberg, R.F., Yang, L. Q., Groves, D. I., Sai, S. X., Matchan, E., Phillips, D., Kohn, B. P., Miggins, D. P., Liu, Y., Deng, J. 2020. Mesozoic Orogenic Gold Mineralization in the Jiaodong Peninsula, China: A Focused Event at 120 ± 2 Ma during Cooling of Pregold Granite Intrusions. Economic Geology.
- Zhang, Y., Thenkabail, P. S., Wang, P. 2019. A Bibliometric Profile of the Remote Sensing Open Access Journal Published by MDPI between 2009 and 2018. Remote Sensing 11, 91.
- Zhang, Y., Zou, C., Peng, C., Lan, X., Zhang, H. 2023. Geophysics in Antarctic Research: A Bibliometric Analysis. Remote Sensing 15, 3928.
- Zhao, X., Yang, Z., Hou, Z., Zhang, X., Li, Y., Pei, Y., Guan, W.
 2019. The structural deformation characteristics and the control of gold mineralization of the upper Triassic flysch (Langjiexue Group) in Tibetan Plateau. Geological Journal.
- Zhao, X., Xue, C., Zu, B., Seltmann, R., Chi, G., Dolgopolova, A., Andersen, J. C. Ø., Pak, N., Ivleva, E. 2022. Geology and Genesis of the Unkurtash Intrusion-Related Gold Deposit, Tien Shan, Kyrgyzstan. Economic Geology.
- Zhao, Y., Zhang, P., Yang, H., Kou, L., Bi, Z., Yang, Z., Chen, J. 2022. Paleoproterozoic Mineralization of the Lijiapuzi Gold Deposit in the Liaodong Peninsula, NE China: Constraints from 40Ar-39Ar Age, S-Pb Isotopes, and In Situ Analyses. Minerals.

- Zhao, Z. H., Sun, J. G., Li, G. H., Xu, W. X., Chang-Lu, Lü., Wu, S., Guo, Y., Ren, L., Hu, Z. X. 2019. Age of the Yongxin Au deposit in the Lesser Xing'an Range: Implications for an Early Cretaceous geodynamic setting for gold mineralization in NE China. Geological Journal, 54 (4), 2525-2544.
- Zhong, J., Chen, Y. J., Chen, J., Qi, J. P., Dai, M. C. 2018. Geology and fluid inclusion geochemistry of the Zijinshan high-sulfidation epithermal Cu-Au deposit, Fujian Province, SE China: Implication for deep exploration targeting. Journal of Geochemical Exploration.
- Zhou, H., Sun, X., Wu, Z., Huang, Q. 2019. Timing of skarn gold deposition in the giant Beiya polymetallic gold deposit, southwest China: Constraints from in situ monazite SIMS U-Th-Pb geochronology. Ore Geology Reviews.
- Zhou, L., Mernagh, T. P., Lan, T., Tang, Y., Wygralak, A. 2019. Intrusion related gold deposits in the Tanami and Kurundi-Kurinelli goldfields, Northern Territory, Australia: Constraints from LA-ICPMS analysis of fluid inclusions. Ore Geology Reviews.
- Zhou, T., Goldfarb, R. J., Phillips, N.G. 2002. Tectonics and distribution of gold deposits in China – an overview. Miner Deposita 37, 249–282.
- Zhou, X., Pan, T., Ding, Q. F., Cheng, L., Song, K., Liu, F., Gao, Y. 2022. Isotope Geochemistry of the Shenshuitan Gold Deposit within the Wulonggou Gold Field in the Eastern Kunlun Orogen, Northwest China: Implications for Metallogeny. Minerals.
- Zhou, Y., Xu, D., Dong, G., Chi, G., Deng, T., Cai, J., Ning, J., Wang, Z. 2021. The role of structural reactivation for gold mineralization in northeastern Hunan Province, South China. Journal of Structural Geology.
- Zhou, Z., Chen, Z., Zhang, W., Huo, H., Liu, B., Yan, Q., Li, J. 2022. Geology, C-H-O isotopes, and muscovite 40Ar-39Ar dating of the Qingbaishan gold deposit: Implications for tectonism and metallogenesis of early Devonian gold deposits in the Beishan orogen, NW China. Ore Geology Reviews.
- Zoheir, B., Emam, A., Abd El-Wahed, M., Soliman, N. 2019a. Gold endowment in the evolution of the Allaqi-Heiani suture, Egypt: A synthesis of geological, structural, and space-borne imagery data. Ore Geology Reviews.

- Zoheir, B., Emam, A., Abdel-Wahed, M., Soliman, N. 2019b. Multispectral and radar data for the setting of gold mineralization in the South Eastern Desert, Egypt. Remote Sensing.
- Zoheir, B., Feigenson, M., Zi, J. W., Turrin, B., Deshesh, F., El-Metwally, A. 2019c. Ediacaran (600 Ma) orogenic gold in Egypt: age of the Atalla gold mineralization and its geological significance. International Geology Review.
- Zoheir, B., Steele-MacInnis, M., Garbe-Schönberg, D. 2019d. Orogenic gold formation in an evolving, decompressing hydrothermal system: Genesis of the Samut gold deposit, Eastern Desert, Egypt. Ore Geology Reviews.
- Zoheir, B., Goldfarb, R., Holzheid, A., Helmy, H., El Sheikh, A. 2020. Geochemical and geochronological characteristics of the Um Rus granite intrusion and associated gold deposit, Eastern Desert, Egypt. Geoscience Frontiers.